

# **Niuminco Group Limited**

# **SEPTEMBER 2022 QUARTERLY ACTIVITIES REPORT**

Niuminco Group Limited's objective is to establish a substantial resource base in Papua New Guinea, Australia and New Zealand whilst developing its Edie Creek Mine and Ophir Gold Project into successful and profitable mining operations.



#### HIGHLIGHTS

- The Company was advised in September by the PNG Mineral Resources Authority that its Edie Creek mining lease, ML 511, had been extended for a further 10-year term from 5 October 2021 to 4 October 2031.
- In August the Company lodged its application for transfer and change of operator for the Ophir Gold Project exploration and mining permits and was advised by New Zealand Petroleum and Minerals that they were being assessed.
- Minimal development work undertaken at the Edie Creek Mine during the quarter with very limited mining and processing taking place.
- A \$100,000 Redeemable Convertible Note was issued on 30 September for working capital purposes, including finalizing audited financial statements.

#### EDIE CREEK MINE

#### **Mining and Production**

During the September Quarter the Company focused on minimal development works in the Ingopae vein area. Limited mining also took place in the Ingopae area in September.

This selective mining and processing resulted in 1.6 tonnes of wet material being processed at an average recovered gold grade of 33.9g/t, producing 54.2grams (1.74 ounces) of gold and 47.6g (1.53 ounces) of silver. This resulted in sales of AUD\$4,267 (PGK9,923)

Further repairs on the Company's mining fleet were undertaken during the quarter. This is part of an ongoing program to repair and upgrade all the existing mobile mining fleet.

#### **Edie Creek Exploration**

Drill-plan preparation work for the Enterprise diatreme and the Karuka-Enterprise vein systems/stock-work areas was again put on hold for the quarter but, with the renewal of the mining lease, preparations are now underway to commence the proposed 62 shallow hole diamond drilling program as soon as possible.

This drilling program, with a 12-month budget of \$100,000 - \$200,000, aims to achieve two objectives:

- 1. It will form part of the mine grade control program and assist in prioritising the mining of higher-grade vein material as feed for the processing circuit; and,
- 2. Delineating a JORC 2012 Inferred Resource.



The "Koesi Vein" – a 7m wide quartz vein in the Karuka stock-work area.

#### Mining Lease ML 511 Renewal Application

The Company was advised in September by the PNG Mineral Resources Authority that its Edie Creek mining lease, ML 511, had been extended for a further 10-year term from 5 October 2021 to 4 October 2031.

The Company has paid the tenement rental fees for the year ending 4 October 2023 and has received the Mining Lease Instrument signed by the Minister for Mining after picking it up in September.

The renewed lease contains two conditions subsequent:

- 1. The attainment of a JORC Resource within 2 years of the renewal date that is, by 4 October 2023 (with no minimum figure required); and,
- 2. The production of a cumulative total of 2,000 ounces of gold equivalent within 3 years of the lease renewal date that is, by 4 October 2024.

#### MAY RIVER EXPLORATION - EL 2527

This tenement, EL 2527, holds the highly prospective Iku Hill anomalies and base camp area at Hotmin.

Despite the rescheduled Warden's Hearing being held successfully at Hotmin village on 8 June 2021, on 21 September 2021 the Company announced that it had been advised by the Mineral Resources Authority (MRA) that the Minister for Mining had not consented to the application for an extension of its PNG subsidiary's May River exploration licence EL 2527.

So as to preserve the licence and protect its interest, the Company lodged an Application for Leave to apply to the National Court of Papua New Guinea for a Judicial Review of the decision of the Minister and an order to quash the Minister's decision, and associated orders.

The Application for Leave was granted on 14 December 2021 by the presiding Judge, Kandakasi DCJ. The judge also granted a stay over the Minister's decision and restrained any dealings with tenement EL 2527 until the substantive matter is determined. We are currently waiting for the matter to return to court for a direction's hearing and the Company will advise shareholders on progress.

In the interim the Company and Kianantu Resources Ltd further extended the sale agreement until 31 October 2022, with further discussions proposed.

#### CHILLAGOE MINING LEASES 20513, 20515 and 20516

Previous traversing, remote sensing and GSQ airborne geophysical data has confirmed that Sonya Hills has similar geological and surface geochemical parameters as Harpers, immediately to the north (Figure 2), **and similar to the other substantial gold bearing systems in the district, Red Dome and Mungana.** 

During the September Quarter Mr. Nethery carried out further reviews of historical geological data, having planned the first drill-hole (Figure 1) in the June Quarter following the receipt of promising assay results from the 24 rock-chip samples sent to ALS Laboratories, Townsville which confirmed the presence of gold and copper.

Quotes are currently being obtained from drilling contractors for the proposed drill hole to be drilled to a depth of approximately 400 metres.

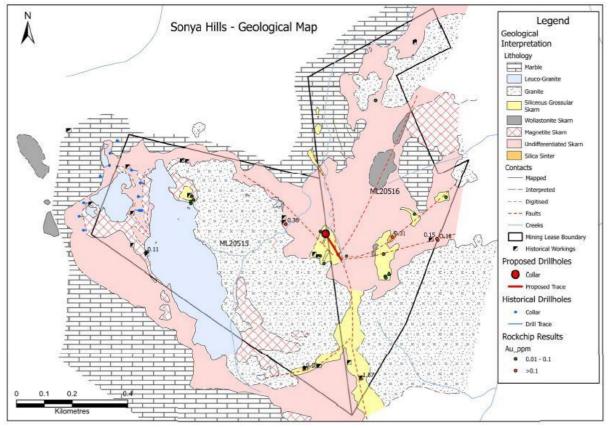


Figure 1: Detailed mapping confirms model & initial drillhole planned

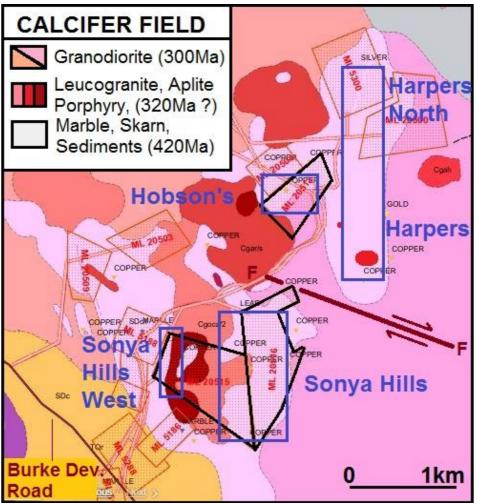


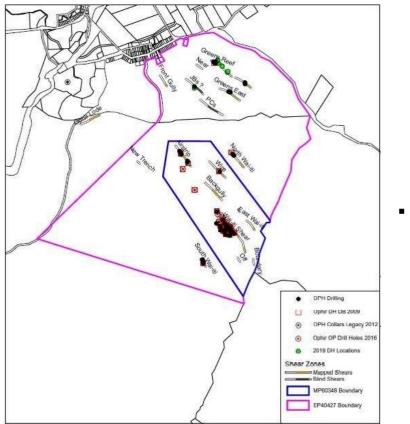
Figure 2: AFM MLs 20513, 20515 & 20516 (black outline), Target areas approximate Boundaries (blue outline), Dextral fault (dark brown), most other MLs are for marble, 1km from Burke Development Road 10km from Chillagoe

#### **OPHIR GOLD PROJECT – NEW ZEALAND**

On 6 June 2022 the Company announced that it had entered into an agreement with Ophir Gold Limited to purchase its 10-year mining permit MP 60348 and 5-year exploration permit EP 60640 granted under the *Crown Minerals Act 1991* in the Central Otago Goldfields area of New Zealand.

The tenements adjoin Santana Minerals Limited's Bendigo-Ophir project which has a recently announced 2 million-ounce Au JORC Inferred Resource and they are approximately 75 kilometres from the 5 million-ounce, world class Macraes Gold Mine.

The project comprises a granted Mining Permit (MP) over c.134 ha in Central Otago for a 10-year period from 31 March 2021 and an Exploration Permit (EP) over c.234 ha for a 5-year period commencing 15 July 2021. The project is approx.30 km from the town of Alexandra in the heart of the Central Otago Goldfields in the South Island.





#### MP60348 / EP60640

- 15 known gold –bearing shear zones

- Wai-ihi in MP 60348
- EP 60640 6 sq km

23

The principal target within the MP is a brittle shear zone-hosted (orogenic) gold deposit (the WSZ deposit) that cross cuts Otago Schist bedrock. Several quartz veins or shear hosted satellite deposits also crop out within both the MP and EP areas in a c.2.5 km wide corridor of mineralised structures. The WSZ varies up to 10.0m in width with an estimated strike length of c.3.0 km.

Historic mining was undertaken within the MP and EP areas in the late 19<sup>th</sup> century (from 1885). Recorded production totalled 2,150 tonnes at an average grade of 9.2g/t Au for 638 ounces Au.

Recent modelling has determined an in-ground resource of 128,000t @ 1.6g/t Au giving 6,600 ounces Au. Based on a preliminary pit design of approx. 300m length and 30-40m depth, a mineable resource (non-JORC) has been defined as 78,000t @ 1.8g/t Au giving 4,500 ounces Au. The mineable resource is only part of the modelled resource, with the deposit open along strike in both directions as well as down dip. Within the MP area a global resource of 17,000 ounces Au has been estimated and 35,000 ounces Au for the EP area.

Power services and water are located at the boundary and the Company has access to mining equipment with suitable labour/mining skills available in the area.

In consideration for the purchase, NIU has paid an AUD\$1,000 deposit and agreed to make a payment of \$99,000 65 business days from the agreement execution date and a further payment of AUD\$900,000 36 months from the date of execution. NIU plans to undertake an exploration and mine development program with minimum committed expenditure of up to AUD\$1,000,000 in the first year ending 31 May 2023 and up to a further AUD\$1,000,000 in the second year ending 31 May 2024.

#### **OPHIR GOLD PROJECT - New Zealand**



- Wai-ihi and Greens require twinned drill holes to upgrade to JORC Resource.
- Multiple gold-bearing shears, like Macraes, open down dip & along strike
- Amenable to gravity or gravity
   – flotation concentration



26

During the quarter the Company lodged transfer and change of operator applications for both the mining permit and the exploration permit, and also applied for a deferment of the permits starting dates to 1 October 2022 from 31 March 2021 and 15 July 2021 respectively.

The Company also agreed with the vendors to defer the next payment of AUD\$99,000 until 30 November 2022.

NIU proposes to fund the acquisition from future operating income and/or borrowings and/or capital raisings.

Final completion is subject to registration of the transfers with the relevant New Zealand authorities.

#### CORPORATE

A \$100,000 Redeemable Convertible Note was issued on 30 September for working capital purposes, including finalizing audited financial statements and meeting share registry and listing fees to enable reinstatement to trading on PNGX Markets Ltd, Papua New Guinea's National Securities Exchange.

On 21 September 2021 the Company announced that it had been advised by the Mineral Resources Authority (MRA) that the Minister for Mining had not consented to the application for an extension of its PNG subsidiary's May River exploration licence EL 2527.

The extension of this exploration licence is a pre-condition of the Share Purchase Agreement ("SPA") for the sale of the May River project to Kainantu Resources Ltd (KRL) for a consideration of AUD500,000 in cash and KRL shares. This pre-condition required satisfaction by no later than 31 October 2021 for the SPA to remain on foot, or such later date as KRL may agree at its discretion. KRL and Niuminco agreed to further extend the SPA until 31 October 2022 with further discussions proposed.

So as to preserve the licence and protect its interest, the Company lodged an Application for Leave to apply to the National Court of Papua New Guinea for a Judicial Review of the decision of the Minister and an order to quash the Minister's decision, and associated orders.

The Application for Leave was granted on 14 December 2021 by the presiding Judge, Kandakasi DCJ. The judge also granted a stay over the Minister's decision and restrained any dealings with tenement EL 2527 until the substantive matter is determined. The Company is still waiting for the matter to return to court for a direction's hearing and the Company will advise shareholders on progress.

ak

Authorised for release by Tracey Lake, Managing Director, on behalf of the Board of Niuminco Group Limited. 31 October 2022

The information in this report that relates to exploration/mining and production results is based on Information reviewed by John Nethery (BSc Dip Ed.) who is a Fellow of the Australasian Institute of Mining and Metallurgy (Chartered Professional) and a Fellow of the Australian Institute of Geoscientists. Mr. Nethery is an employee of Nedex Pty Ltd which is a shareholder in the Company and is a Director of the Company and has sufficient experience relevant to the style of mineralisation and type of deposit under consideration and to the activity he is undertaking to qualify as a Competent Person as defined in the 2012 Edition of the "Australasian Code for Reporting of Exploration Results, Mineral Resources and Ore Reserves". Mr. Nethery consents to the inclusion in the report of the matters based on this information in the form and context in which it appears.

Niuminco confirms that it is not aware of any new information or data that materially affects the information included in all PNGX announcements referenced in this release, and that all material assumptions and technical parameters underpinning the estimates in these announcements continue to apply and have not materially changed.

### SCHEDULE OF TENEMENTS

Permit Type	Permit Number	Location	Held Via	Beneficial %	Agreement Type
PAPUA NEW GUIN	IEA ASSETS				
Exploration Licence	EL 2527 - expired April 2020	May River	Niuminco (ND) Limited	100	
Exploration Licence	EL 2527 Renewal refused. Appeal lodged	May River	Niuminco (ND) Limited	100	
Mining lease	ML 511 Renewal lodged	Edie Creek	Niuminco Edie Creek Limited Niuminco EC Ltd	83 17	
AUSTRALIAN ASSE	TS	1			1
Mining lease – transfer pending	ML 20513	Chillagoe, Qld	Niuminco Group Limited	90	
Mining lease – transfer pending	ML 20515	Chillagoe, Qld	Niuminco Group Limited	90	
Mining lease – transfer pending	ML 20516	Chillagoe, Qld	Niuminco Group Limited	90	
NEW ZEALAND ASSETS					
Mining Permit – transfer pending	MP 60348	Ophir, Otago	Niuminco New Zealand Ltd	100	
Exploration Permit – transfer pending	EP 60640	Ophir, Otago	Niuminco New Zealand Ltd	100	

## JORC Code, 2012 Edition – Table 1 report to accompany the September 2022 Quarterly Activities Report on exploration/mining and production results.

#### Section 1 Sampling Techniques and Data

Criteria	JORC Code explanation	Commentary
Sampling techniques	<ul> <li>Nature and quality of sampling (eg cut channels, random chips, or specific specialised industry standard measurement tools appropriate to the minerals under investigation, such as down hole gamma sondes, or handheld XRF instruments, etc). These examples should not be taken as limiting the broad meaning of sampling.</li> <li>Include reference to measures taken to ensure sample representivity and the appropriate calibration of any measurement tools or systems used.</li> <li>Aspects of the determination of mineralisation that are Material to the Public Report.</li> <li>In cases where 'industry standard' work has been done this would be relatively simple (eg 'reverse circulation drilling was used to obtain 1 m samples from which 3 kg was pulverised to produce a 30 g charge for fire assay'). In other cases more explanation may be required, such as where there is coarse gold that has inherent sampling problems. Unusual commodities or mineralisation types (eg submarine nodules) may warrant disclosure of detailed information.</li> </ul>	<ul> <li>This is reporting a mining exercise. Only qualitative sampling by panning of small amounts of mined vein material and low grade/waste material adjoining the vein was done to establish the presence of free gold before mining, separation of waste and transporting of both vein material and/or waste to the production plant for separate processing.</li> <li>The vein was exposed by removing overburden and adjoining waste material with the use of an excavator and/or a bulldozer.</li> <li>The vein material was predominantly mined by hand or occasionally by using the small, 6-tonne excavator, loaded into tubs, or the bucket of the loader, then transported to the gold room for processing through the barrels or the bedan bowl.</li> <li>The low grade/ waste material adjoining the vein was stockpiled, panned and if showing some visible gold, trucked to the ROM pad for loading into the ball mill feed hopper, and processing through the ball mill.</li> </ul>
Drilling techniques	• Drill type (eg core, reverse circulation, open-hole hammer, rotary air blast, auger, Bangka, sonic, etc) and details (eg core diameter, triple or standard tube, depth of diamond tails, face-sampling bit or other type, whether core is oriented and if so, by what method, etc).	No drilling was done.

Criteria	JORC Code explanation	Commentary
Drill sample recovery	<ul> <li>Method of recording and assessing core and chip sample recoveries and results assessed.</li> <li>Measures taken to maximise sample recovery and ensure representative nature of the samples.</li> <li>Whether a relationship exists between sample recovery and grade and whether sample bias may have occurred due to preferential loss/gain of fine/coarse material.</li> </ul>	<ul> <li>No core sample recovery, as no drilling was done.</li> </ul>
Logging	<ul> <li>Whether core and chip samples have been geologically and geotechnically logged to a level of detail to support appropriate Mineral Resource estimation, mining studies and metallurgical studies.</li> <li>Whether logging is qualitative or quantitative in nature. Core (or costean, channel, etc) photography.</li> <li>The total length and percentage of the relevant intersections logged.</li> </ul>	<ul> <li>No core samples logged, as no drilling was done.</li> <li>The weight of material processed through each of the ball mill and the barrels (or rod mills) is calculated by recording the number of hopper loads processed through the ball mill and the number of barrels processed each day.</li> </ul>
Sub- sampling techniques and sample preparation	<ul> <li>If core, whether cut or sawn and whether quarter, half or all core taken.</li> <li>If non-core, whether riffled, tube sampled, rotary split, etc and whether sampled wet or dry.</li> <li>For all sample types, the nature, quality and appropriateness of the sample preparation technique.</li> <li>Quality control procedures adopted for all subsampling stages to maximise representivity of samples.</li> <li>Measures taken to ensure that the sampling is representative of the in situ material collected, including for instance results for field duplicate/second-half sampling.</li> <li>Whether sample sizes are appropriate to the grain size of the material bains compled.</li> </ul>	<ul> <li>No drill core, as no drilling was done.</li> <li>The vein material and low grade/waste material were separated during the mining operation as described above and delivered separately to the gold room/processing plant.</li> <li>The vein material was taken to the gold room for processing through the barrels, where the quantity and weight of material processed and wet amalgam produced is recorded after each barrel or bowl is processed, then tallied on a daily basis</li> <li>The low grade/waste material was delivered to the ball mill ROM pad, loaded into the feed hopper and then processed through the ball mill and Inline Spinner concentrators before then being amalgamated in the bedan bowl. The quantity and weight of material processed and wet amalgam produced from the ball mill is recorded daily, along with the number of hours that the mill ran.</li> <li>The recording of each barrel or bowl processed, the daily ball mill volumes and weight and wet amalgam produced is supervised, overseen and checked by the Company's Metallurgist and Processing Manager and/or the Assistant Processing Manager and/or the Mine Manager.</li> </ul>
Quality of assay data and	<ul> <li>The nature, quality and appropriateness of the assaying and laboratory procedures used and whether the technique is considered partial or total.</li> <li>For geophysical tools, spectrometers, handheld XRF</li> </ul>	<ul> <li>Gold and silver are recovered using mercury amalgamation.</li> <li>Mercury is added directly into to the barrels (small rod mills) with the vein material and water. The vein material is then milled/processed for 1 to 2 hours, washed out of the barrels by hosing and then the residual amalgamated material has the mercury squeezed out of it. The wet amalgam is then weighed and stored in a safe before being retorted. The retorted material/dore is weighed, stored and then delivered to the Company's gold buyer</li> </ul>

Criteria	JORC Code explanation	Commentary
laboratory tests	<ul> <li>instruments, etc, the parameters used in determining the analysis including instrument make and model, reading times, calibrations factors applied and their derivation, etc.</li> <li>Nature of quality control procedures adopted (eg standards, blanks, duplicates, external laboratory checks) and whether acceptable levels of accuracy (ie lack of bias) and precision have been established.</li> </ul>	<ul> <li>The quantity of mercury used in each barrel is also recorded. The material that has been washed from the barrels is captured/stored in a concrete drain and sump and then reprocessed through using the same processing operation. This is known as 'regrinding" and the wet amalgam produced is again recorded, weighed and stored, before retorting and delivery.</li> <li>Concentrate from the ball mill and spinners is placed in the bedan bowl, mercury and water are added and after grinding the residual amalgamated material treated the same way as the barrel material</li> </ul>
Verification of sampling and assaying	<ul> <li>The verification of significant intersections by either independent or alternative company personnel.</li> <li>The use of twinned holes.</li> <li>Documentation of primary data, data entry procedures, data verification, data storage (physical and electronic) protocols.</li> <li>Discuss any adjustment to assay data.</li> </ul>	<ul> <li>The wet amalgam produced is recorded separately for each barrel processed and reprocessed (reground), and for each bedan bowl of ball mill concentrate or other vein material processed , and these are tallied and recorded on a daily basis.</li> <li>The total amount of wet and retorted amalgam is then recorded when a delivery and sale is to be made and the gold buyer smelts the retorted dore, and reports the quantity of gold and silver produced form that delivery batch</li> <li>This data is from the buyer's laboratory which can be audited if required</li> </ul>
Location of data points	<ul> <li>Accuracy and quality of surveys used to locate drill holes (collar and down-hole surveys), trenches, mine workings and other locations used in Mineral Resource estimation.</li> <li>Specification of the grid system used.</li> <li>Quality and adequacy of topographic control.</li> </ul>	Mine extraction site is recorded by DGPS
Data spacing and distribution	<ul> <li>Data spacing for reporting of Exploration Results.</li> <li>Whether the data spacing and distribution is sufficient to establish the degree of geological and grade continuity appropriate for the Mineral Resource and Ore Reserve estimation procedure(s) and classifications applied.</li> <li>Whether sample compositing has been applied.</li> </ul>	• As these are mining production results,, the distribution of, and area from which the vein material is recovered is not accurately recorded, but as the material and amalgam produced is recorded from separate batches, and on individual days, grade variations can be calculated , but are reported as an "average" over certain periods.
Orientation of data in relation to geological structure	<ul> <li>Whether summe compositing has been abouted.</li> <li>Whether the orientation of sampling achieves unbiased sampling of possible structures and the extent to which this is known, considering the deposit type.</li> <li>If the relationship between the drilling orientation and the orientation of key mineralised structures is considered to have introduced a sampling bias, this should be assessed and reported if material.</li> </ul>	<ul> <li>These are the results of on-going mining operations, no drilling programs are currently underway in this area.</li> </ul>

Criteria	JORC Code explanation	Commentary
Sample security	• The measures taken to ensure sample security.	<ul> <li>Chain of custody is managed by Niuminco. Material is supervised from mining through production to sale of production.</li> </ul>
Audits or reviews	• The results of any audits or reviews of sampling techniques and data.	<ul> <li>No audits or reviews have been carried out at this stage, but are always available to be undertaken.</li> </ul>

#### Section 2 Reporting of Exploration/Mining Production Results

Criteria	JORC Code explanation	Commentary
Mineral tenement and land tenure status	<ul> <li>Type, reference name/number, location and ownership including agreements or material issues with third parties such as joint ventures, partnerships, overriding royalties, native title interests, historical sites, wilderness or national park and environmental settings.</li> <li>The security of the tenure held at the time of reporting along with any known impediments to obtaining a licence to operate in the area.</li> </ul>	<ul> <li>The results reported relate to mining carried out within Mining Lease Number 462. This is one of the contiguous Mining Leases held by Niuminco collectively known as the Edie Creek Leases. They are ML, 144, 380, 384 - 392, 402 - 410, 444 - 446 &amp; 462. The Leases are issued under the Authority of the PNG Mining Act (1992).</li> <li>Niuminco holds an 100% interest in the ML's.</li> <li>A royalty on production of Kina10/oz up to 20,000oz and Kina5/oz is payable to Barrick in ML 144.(2.5 Kina are approximately equal to 1\$Aus).</li> <li>The tenements are in good standing and no known impediments exist.</li> </ul>

Criteria	JORC Code explanation	Commentary
Exploration done by other parties	Acknowledgment and appraisal of exploration by other parties.	<ul> <li>Gold lodes were originally discovered in the area by individual prospectors in the mid 1920's. Mining has been conducted at Edie lode for almost 90 years and approximately 75,000 oz has been produced.</li> <li>Renison Goldfields Consolidated drilled 2 diamond holes in 1988 and conducted surface geochemical sampling. The sampling protocols employed are similar to those currently used by Niuminco, are of standard industry practice employing geochemical analysis of sawn half core, and are deemed appropriate for epithermal gold mineralisation. ANALABS laboratories were used for Au analyses. Method GG334; 30g sample, aqua regia digest, carbon rod.</li> <li>Niuminco are unable to verify the integrity of the sampling and assay protocols of a 12 hole program carried out by Edie Creek Mining in JV with Wayburn Resources in 1997. Until the results can be verified, the results will be deemed as a geochemical indicator guide to mineralisation.</li> <li>Sampling of core from the Niuminco 2010-2011 drill program followed identical sampling protocols as those currently used. Samples were dispatched to ALS Townsville for analysis. Assay method for Au assays was screen fire assay on all of the oversize fraction and two samples each of 30g of the undersize fraction. Other elements by ICP.</li> <li>Mincor carried out drilling, geochemistry and geophysics on the ML's during a JV with Niuminco from 2011 - 2013. The drilling and geochemical program followed identical sampling protocols to those of Niuminco in its 2010-2011 and current campaign. Intertek Lae completed the analytical work.</li> </ul>
Geology	• Deposit type, geological setting and style of mineralisation.	<ul> <li>Mineralisation at Edie Creek is classified as low sulphidation epithermal gold-silver-quartz- carbonate mineralisation in an island arc setting.</li> </ul>
Drill hole Information	<ul> <li>A summary of all information material to the understanding of the exploration results including a tabulation of the following information for all</li> </ul>	No drilling was done

Criteria	JORC Code explanation	Commentary
Data aggregation methods	<ul> <li>drill holes: <ul> <li>easting and northing of the drill hole collar</li> <li>elevation or RL (Reduced Level – elevation above sea level in metres) of the drill hole collar</li> <li>dip and azimuth of the hole</li> <li>down hole length and interception depth</li> <li>hole length.</li> </ul> </li> <li>If the exclusion of this information is justified on the basis that the information is not Material and this exclusion does not detract from the understanding of the report, the Competent Person should clearly exnlain why this is the case</li> <li>In reporting Exploration Results, weighting averaging techniques, maximum and/or minimum grade truncations (eg cutting of high grades) and cut-off grades are usually Material and should be stated.</li> <li>Where aggregate intercepts incorporate short lengths of high grade results and longer lengths of low grade results, the procedure used for such aggregation should be stated and some typical examples of such aggregations should be shown in detail.</li> <li>The assumptions used for any reporting of metal equivalent values should be clearly stated.</li> </ul>	<ul> <li>No reporting of metal equivalents is used.</li> <li>The gold and silver figures recorded are the actual gold and silver produced and sold on any given day and are provided by the Company's gold buyer following their smelting and assaying of the delivered dore.</li> <li>The average grade of the gold reported for, or over, a certain period/number of days is calculated by dividing the quantity of gold produced and sold for that period by the respective weights of the vein material and waste material processed in that same period. The proportional split between the gold produced from the vein material and the low grade/waste material is calculated by using the same direct proportion of wet amalgam produced from each material over that period.</li> </ul>
Relationship between mineralisation widths and intercept lengths	<ul> <li>These relationships are particularly important in the reporting of Exploration Results.</li> <li>If the geometry of the mineralisation with respect to the drill hole angle is known, its nature should be reported.</li> <li>If it is not known and only the down hole lengths are reported, there should be a clear statement to this effect (eg 'down hole length, true width not known').</li> </ul>	<ul> <li>The geometry of the mineralized material is incompletely known and determination of that is partly the reason for the shallow mining extraction.</li> </ul>

Criteria	JORC Code explanation	Commentary
Diagrams	<ul> <li>Appropriate maps and sections (with scales) and tabulations of intercepts should be included for any significant discovery being reported These should include, but not be limited to a plan view of drill hole collar locations and appropriate sectional views.</li> </ul>	Refer to previous reports. This update does not require sections.
Balanced reporting	• Where comprehensive reporting of all Exploration Results is not practicable, representative reporting of both low and high grades and/or widths should be practiced to avoid misleading reporting of Exploration Results.	<ul> <li>Broad surface geochemical exploration results are reported as being anomalous or not. Subdivision into specific class intervals will be tabled. Reporting of continuous significant surface assays, and assays to 50m below the surface, use no Au cut-off. No top cut has been applied.</li> </ul>
Other substantive exploration data	<ul> <li>Other exploration data, if meaningful and material, should be reported including (but not limited to): geological observations; geophysical survey results; geochemical survey results; bulk samples – size and method of treatment; metallurgical test results; bulk density, groundwater, geotechnical and rock characteristics; potential deleterious or contaminating substances.</li> </ul>	•
Further work	<ul> <li>The nature and scale of planned further work (eg tests for lateral extensions or depth extensions or large- scale step-out drilling).</li> <li>Diagrams clearly highlighting the areas of possible extensions, including the main geological interpretations and future drilling areas, provided this information is not commercially sensitive.</li> </ul>	<ul> <li>Niuminco will carry out a scout drilling program over known veins, and gold anomalous rock/channel chip samples within the Edie Creek leases that are determined by excavation to be of adequate size and grade to warrant such a program.</li> </ul>